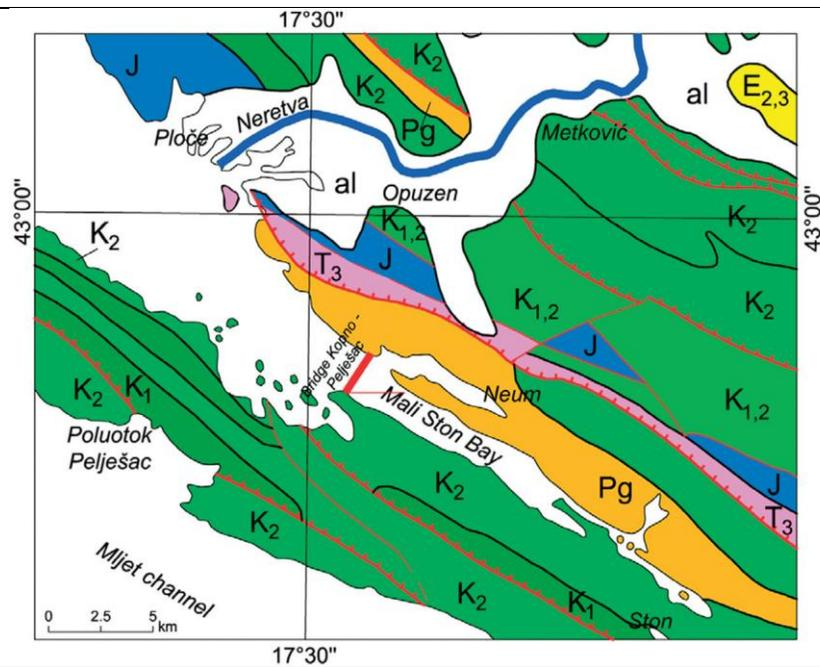





8. i 9.




LEGEND

- al Alluvium
- E<sub>2,3</sub> Flysch
- Pg Limestones and dolomites
- K<sub>2</sub> Limestones and dolomites
- K<sub>1,2</sub> Limestones and dolomites
- K<sub>1</sub> Limestones and dolomites
- J Limestones
- T<sub>3</sub> Limestones and dolomites

10.



13.



14.



15.



16.

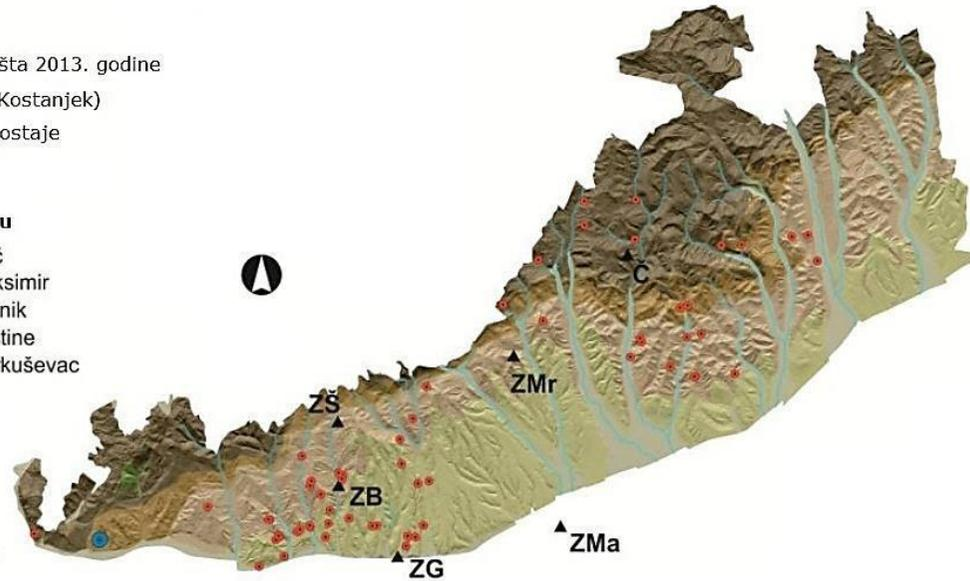
### Legenda

- prijavljena klizišta 2013. godine
- zdenac (klizište Kostanjek)
- ▲ meteorološke postaje

### Meteorološke postaje u Zagrebu

- ZG Zagreb-Grič
- ZMa Zagreb-Maksimir
- ZB Zagreb-Bijenik
- ZŠ Zagreb-Šestine
- ZMr Zagreb-Markuševac
- Č Čučerje

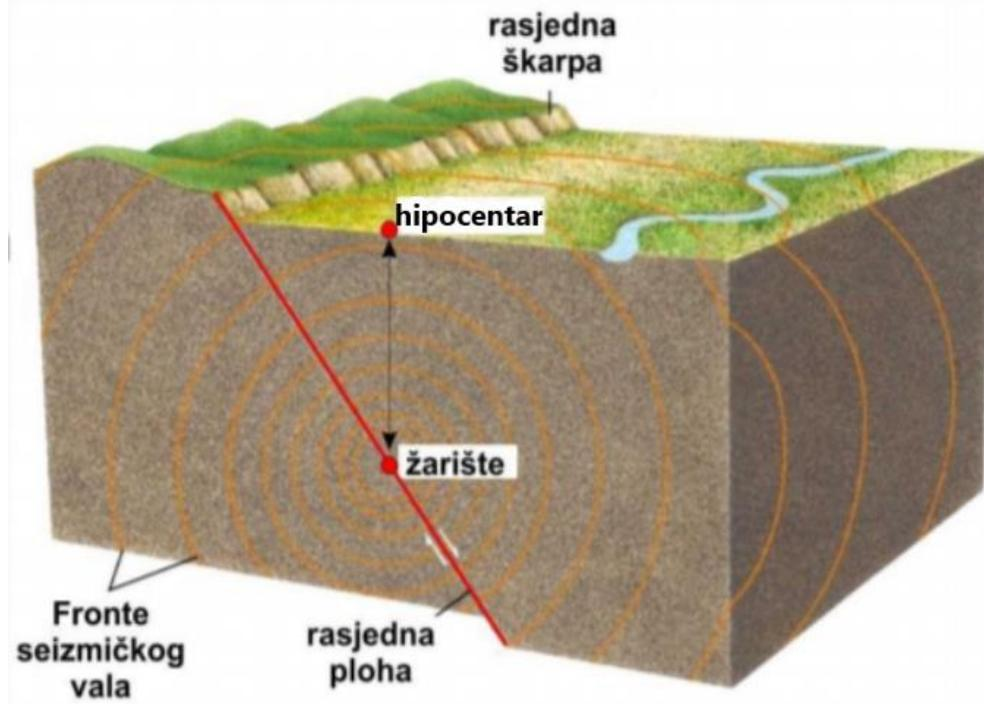
0 2 4 km



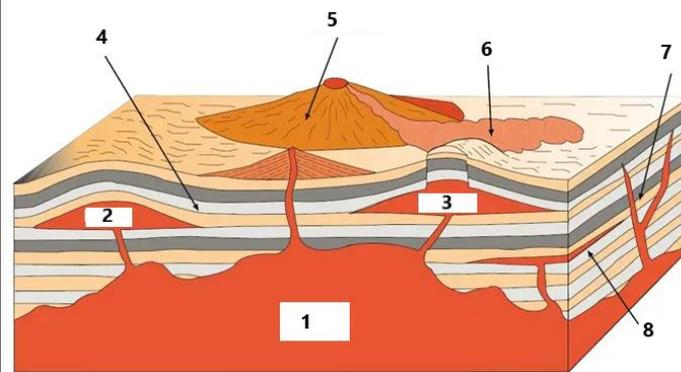




22.

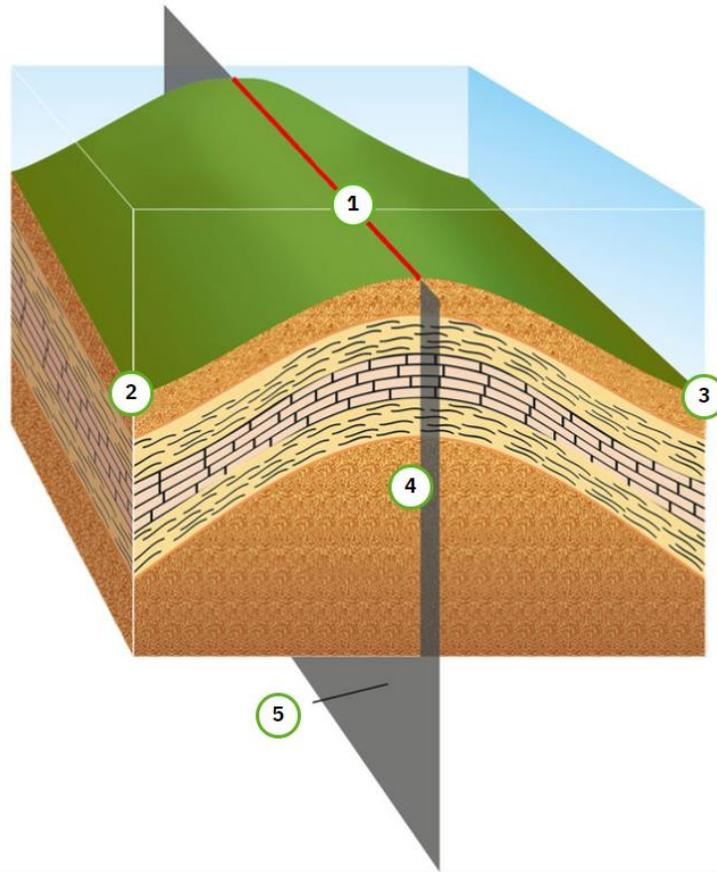


23.






24.



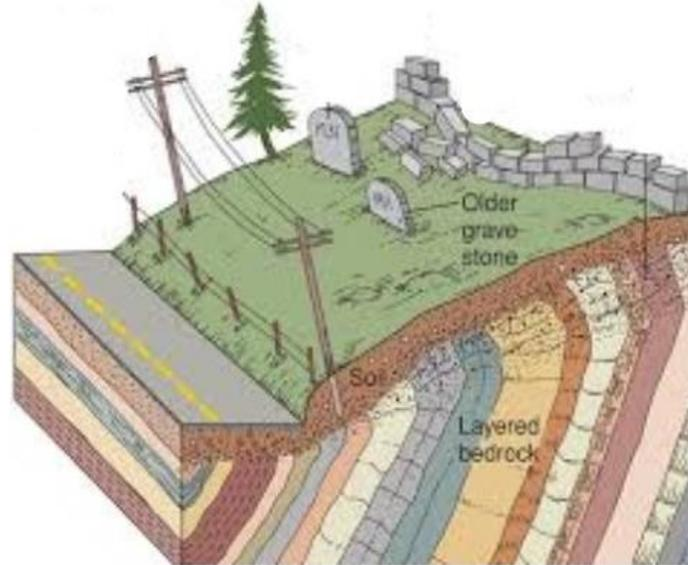
25.



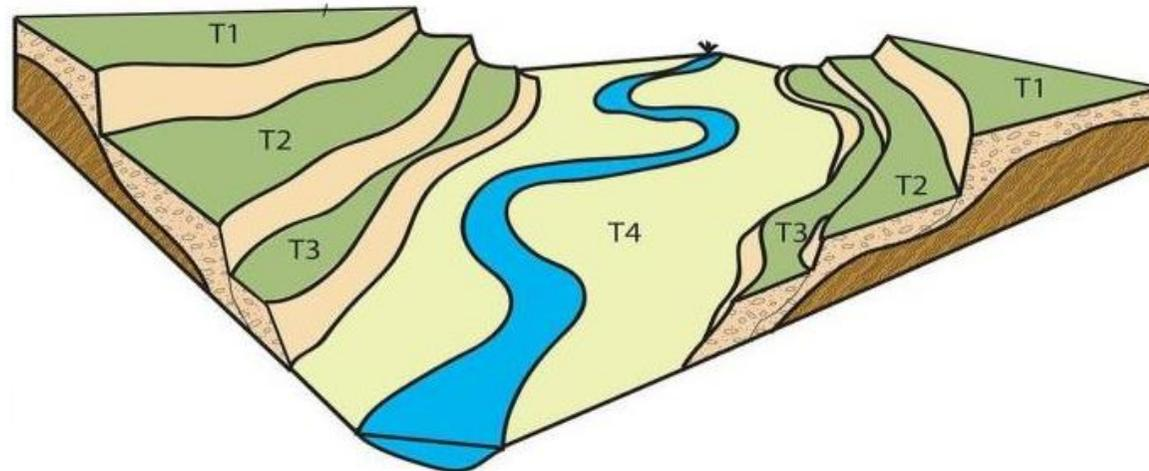
26.



30.



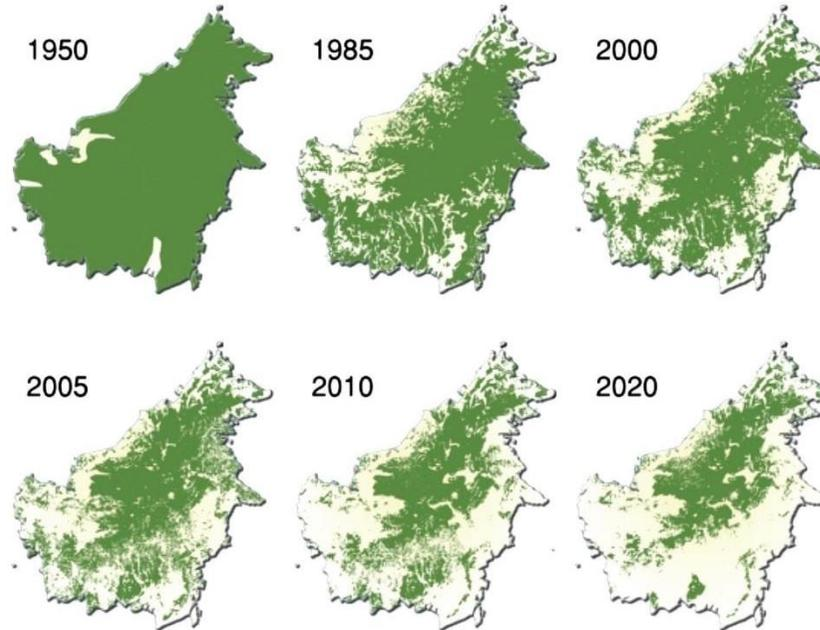
31. i 32.



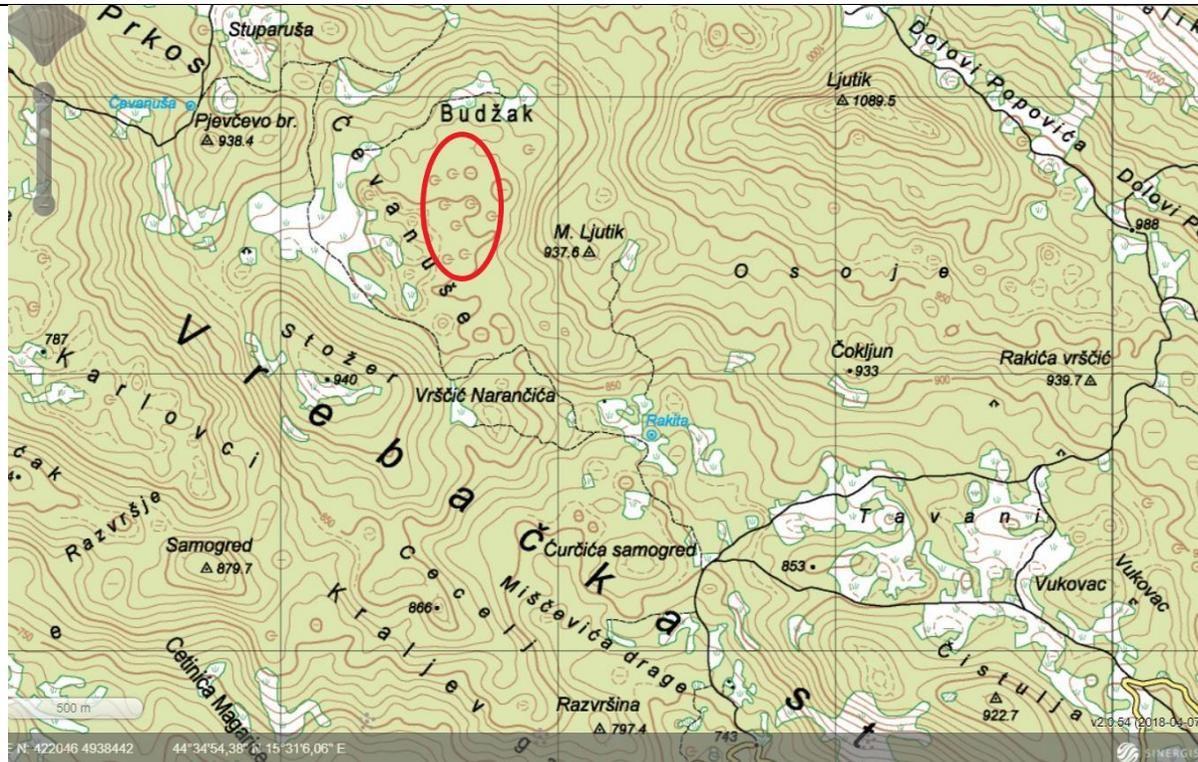
34.



35.




37. i 38.



42. i 43.



45.

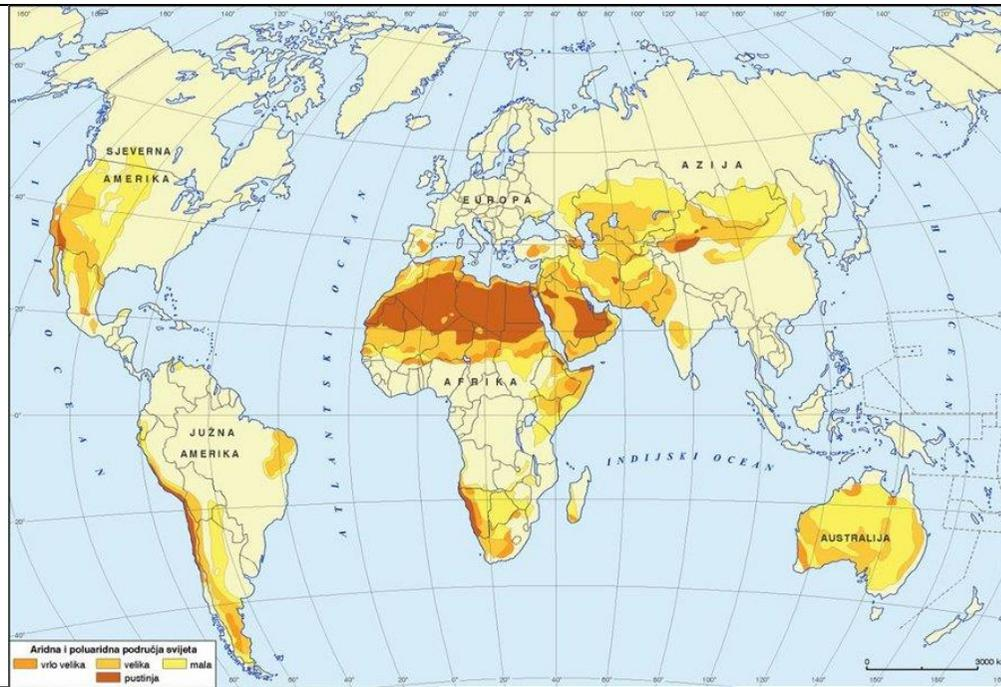


46.



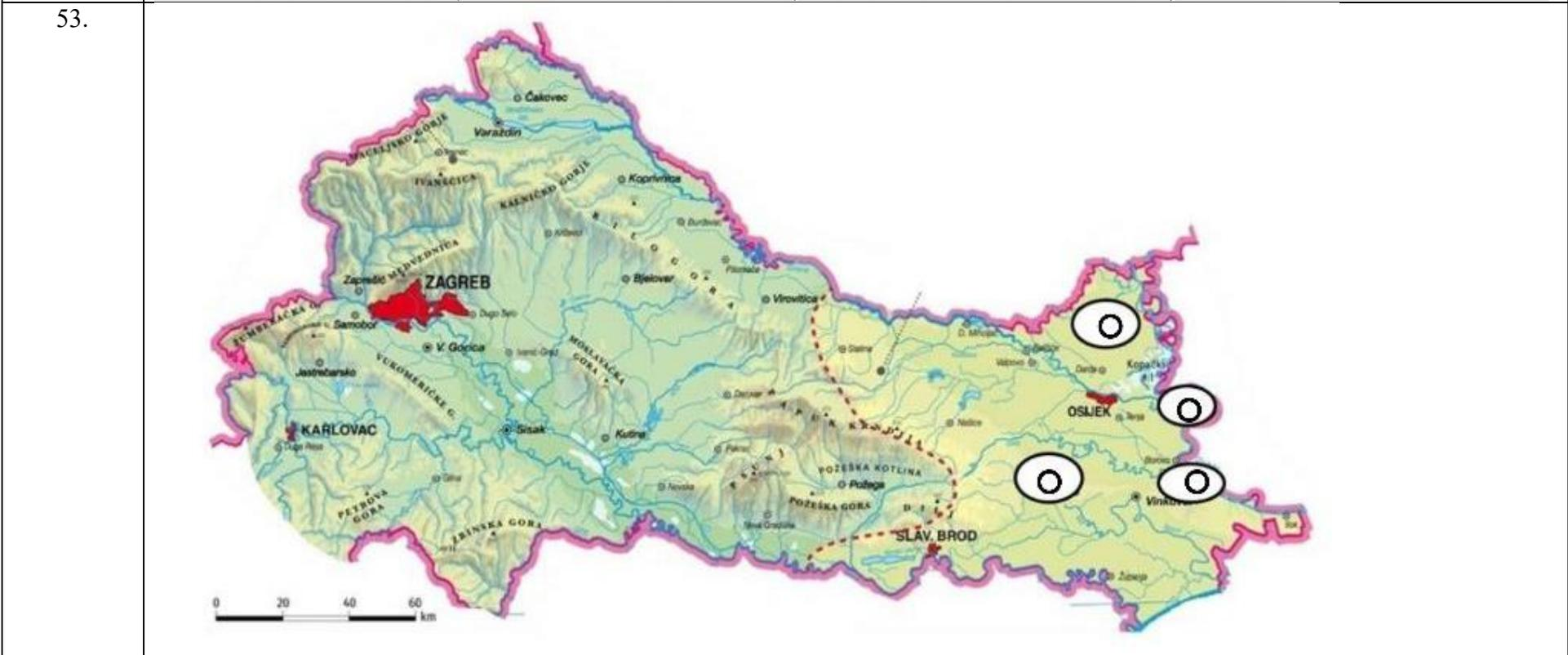
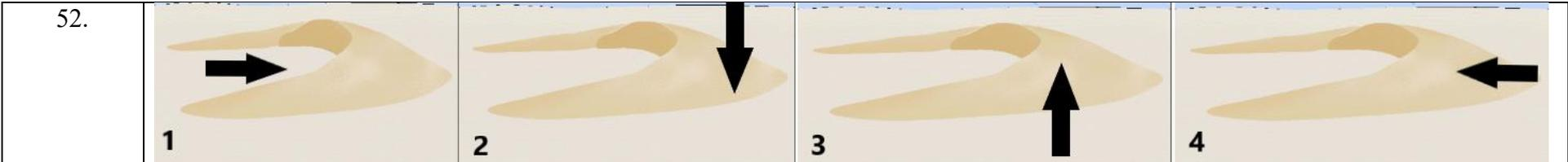


47.

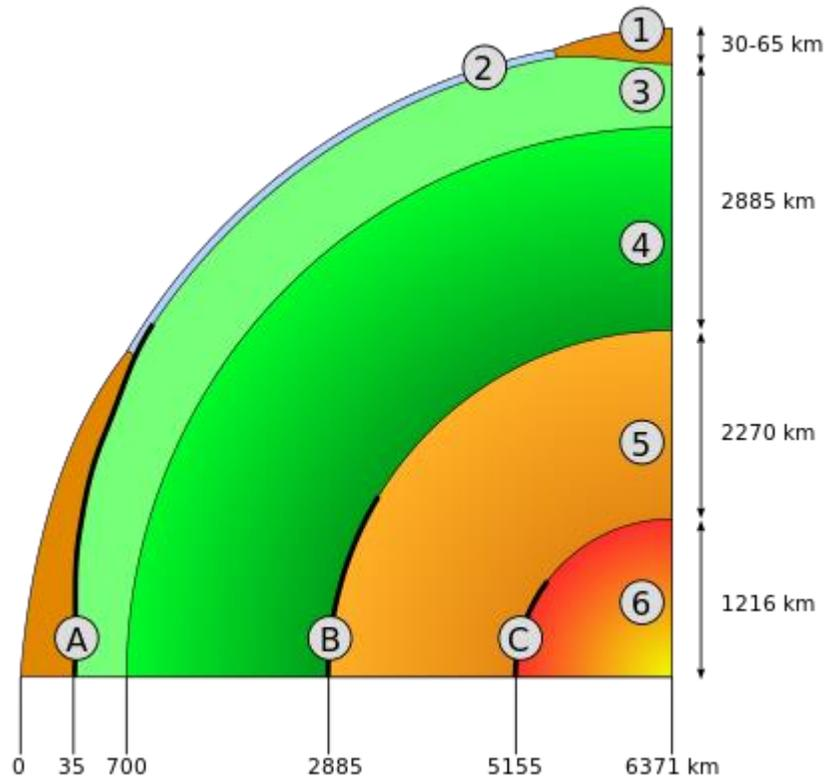


51.

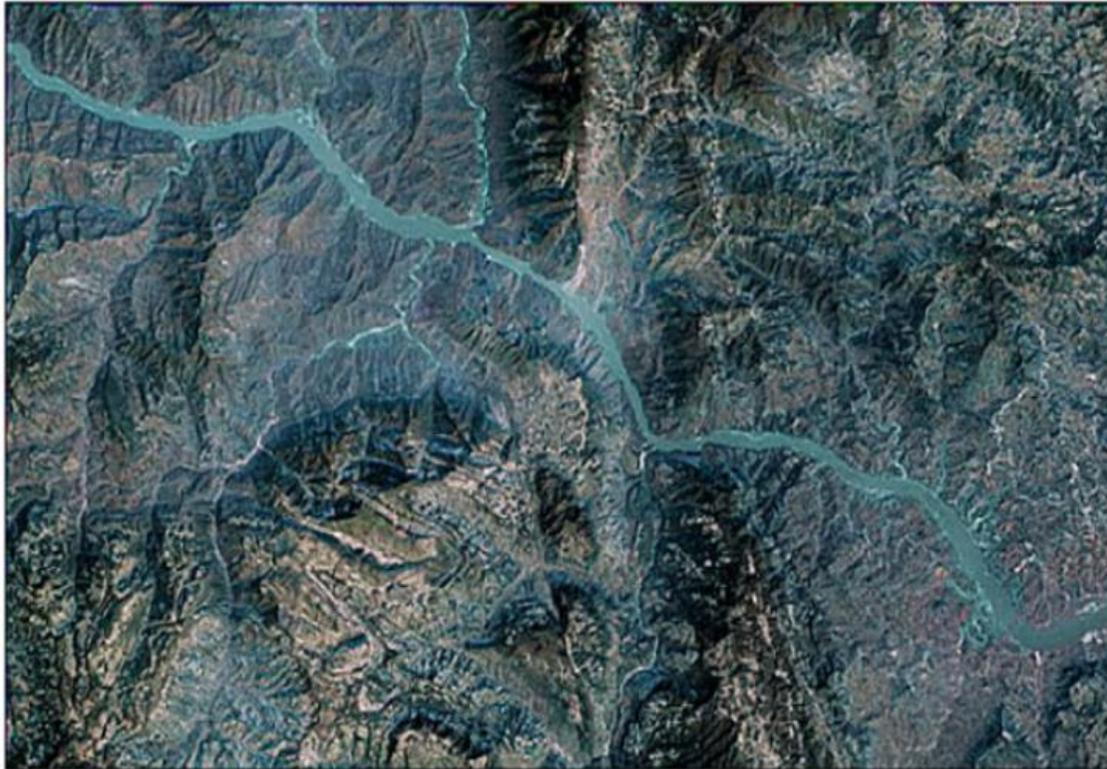




54.



56.



April 17, 1987



November 7, 2006

50. Koji je čimbenik imao odlučujuću ulogu na oblikovanje prostora prikazanog na priloženim satelitskim snimkama?

- a) djelovanje leda
- b) erozijska snaga rijeka
- c) nagib padine
- d) smjer vjetra
- e) utjecaj čovjeka